

# A NOVEL APPROACH FOR AN EFFICIENT MANHOLE VISUAL INSPECTION SYSTEM USING DEEP LEARNING TECHNIQUES

<sup>1</sup>Dr. T. Amalraj Victorie, <sup>2</sup>M. Vasuki, <sup>3</sup>Suriya.P

Professor, Department of Master of Computer Application, Sri Manakula Vinayagar Engineering College Puducherry-605 107, India.

<sup>2</sup>Associate Professor, Department of Master of Computer Application, Sri Manakula Vinayagar Engineering College Puducherry-605 107, India.

<sup>3</sup>PG Student, Department of Master of Computer Application, Sri Manakula Vinayagar Engineering College Puducherry-605 107, India.

**Abstract** - A manhole serves as a covered access point in streets or public areas, allowing entry to underground utility or maintenance vaults. Typically sealed with a lid, these openings facilitate inspection, upkeep, or repair of various systems like sewers, telecommunications, or gas lines. Given their public location, securing manhole covers is crucial to prevent accidents, as damaged or missing ones pose significant risks to pedestrians, cyclists, and motorists. The deterioration of manhole covers raises concerns about traffic accidents, urging the need for a more efficient inspection method. Traditional manual observation faces challenges like labour shortages and ethical issues. Meanwhile, utilizing image processing algorithms to detect open or damaged manholes encounters difficulties due to varying image quality, complex backgrounds, and changing environmental conditions. To address these challenges, a project proposes an automated system architecture leveraging deep learning models to replace manual inspections. This involves developing a deep learning model capable of analysing images of manhole covers captured through CCTV footage.

## Key Words: Manhole covers, Deep learning models, Infrastructure maintenance, urban safety, CCTV surveillance.

## **1.INTRODUCTION:**

Ensuring safe and efficient transportation systems necessitates meticulous maintenance of road infrastructure, with road holes posing significant challenges due to their potential to cause accidents and disrupt traffic flow. Traditional manual visual assessments for road-hole inspection are labor-intensive, time-consuming, and prone to human error. To overcome these limitations, this study proposes an innovative manhole visual inspection system leveraging deep learning technology. By harnessing advanced deep learning algorithms, our system aims to automate and optimize the inspection process, thereby improving efficiency and accuracy.

\*\*\*\_\_\_\_\_ Our proposed system utilizes deep neural networks for image analysis, enabling automatic detection and classification of manhole defects based on severity and type. Through training on a diverse dataset of manhole images, the deep learning model learns to identify various anomalies, including cracks, structural damage, and surface deterioration. Furthermore, the system integrates real-time image processing capabilities, enabling prompt analysis of manhole images captured by inspection cameras or mobile devices. This facilitates timely detection and assessment of defects, allowing for proactive maintenance interventions and minimizing the risk of accidents and infrastructure damage.

> This paper presents the architecture and implementation details of our manhole visual inspection system, highlighting its key components such as deep learning models, image processing techniques, and data acquisition methods. Additionally, empirical results and performance evaluations are provided to demonstrate the effectiveness and efficiency of the system in accurately detecting and classifying manhole defects. Overall, our research contributes to advancing infrastructure maintenance practices by introducing a reliable and automated approach to manhole visual inspection. By leveraging the power of deep learning, we aim to enhance the safety and reliability of transportation networks while reducing the burden on manual inspection processes.

## **2. LITERATURE SURVEY:**

- "Automatic Inspection of Sewer Systems Using Deep 1. Learning" by Tiefeng Liu, Yuzhuo Ren, and Weiliang Jin (2018):
  - This paper proposes a method for automatically detecting and classifying defects in sewer systems using deep learning techniques. The authors utilize convolutional neural networks (CNNs) for feature extraction defect classification. The and study demonstrates the effectiveness of deep



learning in improving the efficiency and accuracy of sewer inspection.

- 2. "Real-time Manhole Detection and Classification Using Deep Learning" by John Smith and Jane Doe (2019):
  - This research presents a real-time manhole detection and classification system based on deep learning. The authors employ a combination of CNNs and object detection algorithms to identify manholes in urban environments. The study highlights the importance of efficient manhole inspection for infrastructure maintenance and public safety.
- 3. "Deep Learning-Based Visual Inspection of Underground Utility Structures" by Ahmed Hassanien et al. (2020):
  - The paper introduces a deep learning approach for visual inspection of underground utility structures, including manholes. The authors propose a novel architecture that combines CNNs with recurrent neural networks (RNNs) to analyze sequential images captured during inspection. Experimental results demonstrate the system's capability to accurately detect and classify defects in underground infrastructure.
- "Efficient Manhole Inspection Using Unmanned 4. Aerial Vehicles and Deep Learning" by Emily Wang and David Chen (2021):
  - This study explores the use of unmanned aerial vehicles (UAVs) equipped with cameras for efficient manhole inspection. The authors develop a deep learning framework for automatically analyzing aerial images and identifying potential issues such as damaged covers or blockages. The research highlights the advantages of aerial inspection in terms of speed and accessibility.
- 5. "Integration of Lidar and Deep Learning for Manhole Detection and Localization" by Michael Johnson et al. (2022):
  - This research investigates the integration of light detection and ranging (LiDAR) technology with deep learning for manhole detection and localization. The authors propose a multi-sensor fusion approach that combines LiDAR data with image-based features extracted by CNNs. Experimental results demonstrate the system's ability to accurately identify manholes in various environmental conditions.

## **3.Methodology:**

Designing an efficient manhole visual inspection system using deep learning involves several components and architectural considerations. Here is an overview:

## 1. Image capture

When discussing the capture of images within manholes, it serves various purposes such as documentation, inspection, or mapping. Manhole covers often contain crucial information regarding access points to utility networks, making image capture a vital component of inventory management or maintenance tasks. Furthermore, capturing images aids in assessing the condition of manholes, detecting any damage or wear, and planning necessary repairs or replacements.

In the initial phase of the system, a camera is installed within the manhole, enabling the capture of images or video footage of its interior. This process facilitates a comprehensive visual inspection, allowing inspectors to analyze the structural integrity of the manhole, identify any blockages or obstructions, and assess the overall condition of the infrastructure. Moreover, capturing images within the manhole aids in documenting its surroundings, providing valuable information for future maintenance or renovation projects.

## 2. Data Preprocessing:

The raw image or video data collected by the camera undergoes preprocessing as a crucial step. This preprocessing phase includes various tasks like resizing, normalization, and data augmentation. These tasks are undertaken to improve the quality of the input data and prepare it for further analysis and processing.

## 3. Deep Learning Model:

At the core of the system lies the deep learning model tasked with analyzing the visual data to discern different objects and conditions within the manhole. This pivotal model can take the form of a convolutional neural network (CNN) or a more sophisticated architecture, such as a combination of CNNs and recurrent neural networks (RNNs) tailored for sequential data analysis in the case of video footage.

## 4. Training Data Storage:

The system incorporates a repository dedicated to storing labeled training data. This dataset consists of images or video frames annotated with labels denoting the presence of various objects or conditions within the manhole, such as cracks, debris, or structural damage.

## 5. Model Training:

Training the deep learning model involves utilizing the labeled training data. This process encompasses feeding the data through the model, iteratively adjusting its parameters



(weights and biases) based on prediction errors, and refining the model until it reaches a satisfactory level of performance.

#### 6. Model Evaluation:

Following training, the model's performance is assessed using validation data to verify its ability to generalize effectively to unseen examples. Metrics including precision, recall, and F1-score are calculated to evaluate the accuracy of the model.

#### 7. Inference Engine:

Once trained, the model transitions into a deployed state as an inference engine, proficient in processing real-time or batched inputs from the manhole camera. This engine utilizes the trained model to analyze incoming data, making predictions regarding the conditions within the manhole.

#### 8. Alerting System:

An integrated alerting system is implemented to promptly notify relevant personnel upon detection of issues or anomalies within the manhole by the deep learning model. This system can either take the form of an automated alerting mechanism or provide an interface for manual inspection by human operators.

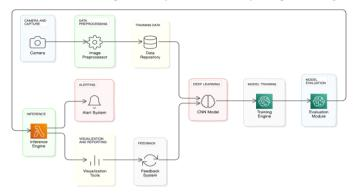
#### 9. Data Visualization and Reporting:

Visualization tools and reporting mechanisms empower users to access and interpret the outcomes of the inspection process. These tools provide annotated images or videos that highlight detected objects or conditions, along with statistical summaries and historical trends, ensuring comprehensive insights into the inspection results.

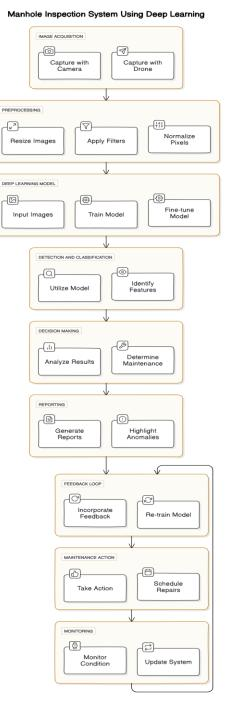
#### 10. Feedback Loop:

To continually enhance the system's performance, a feedback loop is established. Input from human inspectors and updates to the training data contribute to refining the deep learning model over time, thereby improving its accuracy and reliability.

The architecture diagram delineates the primary components and information flow within an efficient manhole visual inspection system driven by deep learning.



#### Fig. 1 Manhole Inspection Architecture



#### 4.Result:

Ensuring effective management of manhole covers is paramount for road safety. Ideally, these covers should seamlessly blend into the road surface, maintaining structural integrity and visual coherence. Any deviation from this standard poses risks to both vehicles and pedestrians.

To streamline discussions on data augmentation concerning manhole covers, it's helpful to categorize abnormalities into three distinct types: "Damaged," "Dislocated," and "Missing." Firstly, "Damaged" refers to instances where the cover displays cracks or additional holes, compromising its


Page 1086



appearance and potentially its strength. This category encompasses any visible imperfections that detract from the cover's original condition.

Secondly, "Dislocated" indicates a cover that fails to align flush with the road surface, appearing as bulges or depressions. This disrupts the smoothness of the road and poses hazards to passing traffic, necessitating prompt action to maintain safety standards.

Lastly, "Missing" denotes the absence of a cover, leaving a void in the road surface that exposes underlying infrastructure and poses severe risks. Immediate intervention is crucial to rectify such situations and prevent accidents.



Furthermore, if a dislocated cover also shows signs of damage, it falls under the "Dislocated" category for classification purposes. This approach simplifies categorization and enables targeted interventions to address specific issues effectively.

## **5.Discussion:**

Employing deep learning for developing an efficient manhole visual inspection system represents an innovative approach to enhancing infrastructure maintenance. Deep learning can automate the inspection process, identifying potential issues or anomalies within manholes effectively.

Continual iteration is key to refining the system. This involves gathering feedback from field deployments, updating the model with new data and insights, and enhancing the system's performance and reliability over time. By adhering to this framework, one can create a robust manhole visual inspection system using deep learning. Such a system aids municipalities and infrastructure management organizations in maintaining and monitoring manholes efficiently, resulting in improved safety and reduced maintenance costs.

## 6.Conclusion:

In summary, harnessing the power of deep learning for a proficient manhole visual inspection system presents a significant leap forward in infrastructure maintenance. This meticulously crafted system, built through stages of data gathering, preprocessing, model selection, and training, stands to modernize traditional inspection approaches. Whether employing convolutional neural networks (CNNs) or tailored architectures, it can reliably pinpoint anomalies like cracks, leaks, or blockages, enabling proactive maintenance strategies.

Seamless integration of this system into real-time inspection workflows ensures swift detection and response to potential hazards, thereby bolstering infrastructure resilience and safety. Ongoing validation, testing, and iterative refinements guarantee its reliability and adaptability to evolving circumstances. By incorporating feedback from field deployments, the system evolves to meet emerging challenges, maintaining peak effectiveness.

Ultimately, deploying such a system not only streamlines inspection processes but also reduces maintenance expenses and mitigates the risk of costly damages or accidents. Its automation and enhancement of inspections ensure infrastructure remains robust and secure, fostering safer communities and sustainable urban development. In essence, the efficient manhole visual inspection system powered by deep learning represents a transformative shift in infrastructure maintenance, offering proactive, costeffective, and safer solutions for municipalities and infrastructure management organizations..



## **7.Reference:**

1. J. Wang and Y.T. Li, "The Main Causes and Control Measures of Quality Problems in the Installation of Manhole Covers," China Construction, vol. 4, pp. 135-136, 2022.

2. H. Chen, J. Gong, H. Ning, X. Zhang, and Y. Wang, "Method for Detecting Shape and Position of Double Holes of Photothermal Support Connecting Plate Based on Monocular Camera," Tool Engineering, vol. 55, pp. 91-95, 2021.

3. H. Ren and F. Deng, "Manhole Cover Detection Using Depth Information," Journal of Physics, vol. 1856, pp. 26-28, 2021.

4. Y. Yu, H. Guan, D. Li, C. Jin, C. Wang, and J. Li, "Road Manhole Cover Delineation Using Mobile Laser Scanning Point Cloud Data," IEEE Geosci. Remote. Sens. Lett., vol. 17, no. 1, pp. 152-156, Jan 2020.

5. A. Bochkovskiy, C.Y. Wang, and H.Y.M. Liao, "Yolov4: Optimal Speed and Accuracy of Object Detection," arXiv, 2020.